Quarterly Progress Report



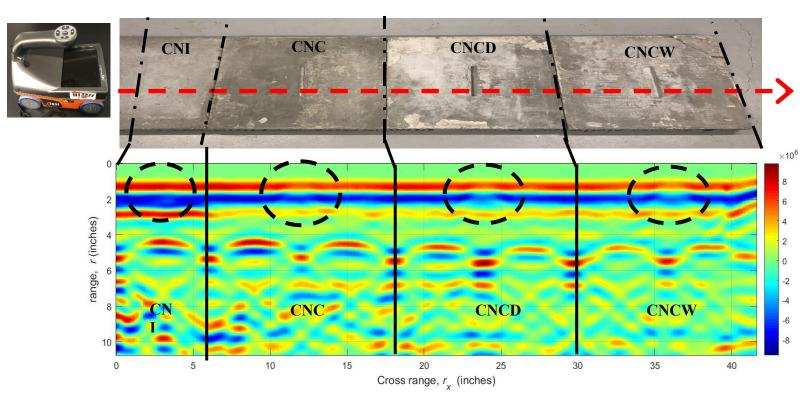
Project Number and Title: 1.4 Electromagnetic Detection and Identification of Concrete Cracking in Highway Bridges
Research Area: Thrust 1: Transportation infrastructure monitoring and assessment for enhanced life
PI: Tzuyang Yu (UMass Lowell)
Co-PI(s): N/A
Reporting Period: 01/01/2020~03/31/2020
Date: 03/31/2020

Overview:

The research problem we are trying to solve is the structural assessment of aging concrete bridges (reinforced and prestressed) in New England, targeting at concrete cracking and degradation. Table 1 provides our progress on individual tasks. Table 2 reports our budget progress.

Table 1: Task Progress						
Task NumberStart DateEnd DatePercent Compared						
Task 1	1/1/19	6/31/19	100%			
Task 2	9/1/19	3/31/20	90%			
Task 3	9/1/19	6/31/20	50%			
Task 4	9/1/19	12/31/20	50%			
Task 5	1/1/20	12/31/20	50%			

Table 2: Budget Progress				
Entire Project Budget Spend Amount Spend Percentage to Date				
\$269,791.11	\$173,364.22	65%		



In the last report, we provided the information on series of image processing techniques to detect the crack in artificially cracked specimens CNI, CNC, CNCD and CNCW using the 1.6 GHz portable ground penetrating radar (GPR). In this report, we formulate the mathematical model to calculate the depth of an artificial crack on concrete panels. Fig. 1 shows the 1.6 GHz GPR and the B-scan GPR images of intact and artificially-cracked

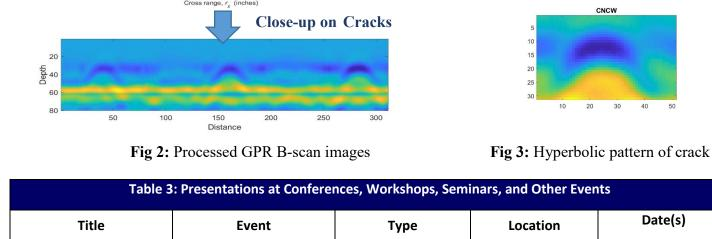
Quarterly Progress Report

N/A

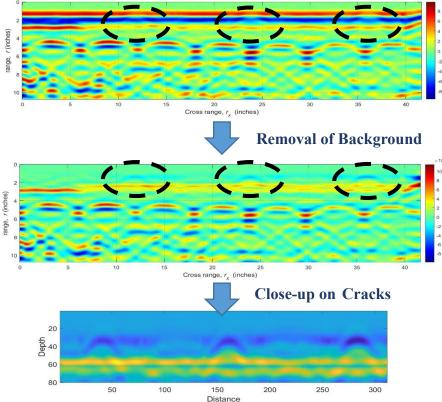
concrete panels. In Fig. 1, it is clear that the presence of an artificial

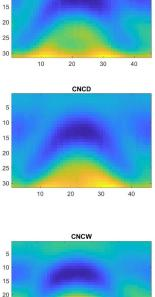
crack on the surface of concrete panels can be detected by the presence of reduced GPR amplitude at the crack location. It is also observed that the change of crack geometry has led to different scattering patterns of hyperbola in the GPR B-scan images, suggesting the promising use of GPR for quantifying crack geometry.

Fig. 2 shows a series of processed GPR B-scan images for background subtraction, consisting of the following two steps: i) development of a representative background signature from the intact specimen CNI, and ii) removal of background signature in the GPR images of specimens CNC, CNCD, and CNCW to reveal the hyperbolic pattern of a crack. Fig. 3 shows the hyperbolic patterns of surface cracks with different geometries. Fig. 4 shows our pattern extraction for the hyperbolas representing different cracks in concrete.



Туре	Title	Citation	Date	Status
v I	Subsurface characterization of		03/27/20	Accepted / Under revision
Peer- reviewed journal	moisture content and the water-to-cement ratio of concrete specimens using synthetic aperture radar imaging	A.Alzeyadi, T. Yu, Journal of Applied Remote Sensing		



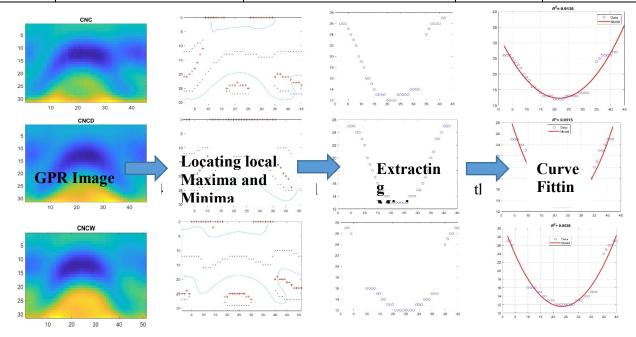


CNC

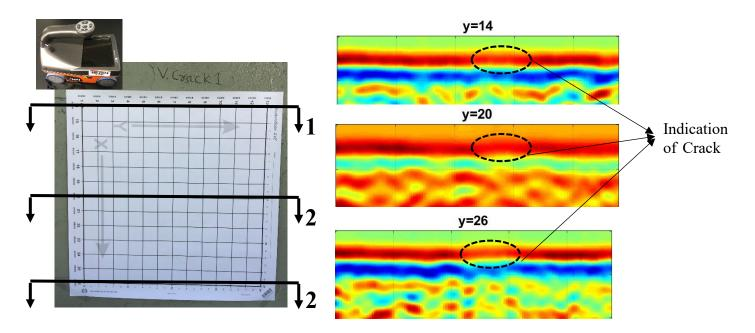
10



Quarterly	Progress Report			ansportation Infrastructure Durability Center AT THE UNIVERSITY OF MAINE
Peer- reviewed journal	Interrelation of Morphological Indices and 2-D Generalized Regularity for Coarse Aggregate in Cement- Based Materials	<u>C. H. Lee</u> , S. J. Lee, <u>M. Shin</u> , and S. Bhattacharya, "Interrelation of Morphological Indices and 2- D Generalized Regularity for Coarse Aggregate in Cement- Based Materials," Construction and Building Materials, 2019	12/31/2019	2nd Review



We also conducted field GPR tests on a concrete bridge with the result shown in Fig. 5. In Fig. 5, our conclusions on the reduced GPR amplitude and an induced hyperbolic pattern representing the presence of a crack are confirmed.



B-Scans at grid line y=14,20,26



Fig. 5: GPR C-scan of crack obtained from the vertical crack on bridge

Participants and Collaborators:

Table 5: Active Principal Investigators, faculty, administrators, and Management Team Members					
Individual Name	Email Address	Department	Role in Research		
Tzuyang Yu	Tzuyang_Yu@UML.EDU	Civil and Environmental Engineering	Project principle investigator and Institutional Lead at UML; overseeing all projects and working on radar imaging and interpretation		

Table 6: Student Participants during the reporting period					
Student Name	Email Address	Class	Major	Role in research	
Ahmed Alzeyadi		Ph.D.	Civil and Environmental Engineering	Design and manufacturing of laboratory specimens, field radar imaging of structures, data analysis and signal processing	
Sanjana Vinayaka		Ph.D.	Civil and Environmental Engineering	Manufacturing of laboratory specimens, field radar imaging of structures, data analysis and signal processing	
Jade Man		Sophomore	Civil and Environmental Engineering	Manufacturing of laboratory specimens	

Table 7: Student Graduates				
Student Name	Role in Research	Degree	Graduation Date	

Table 8: Research Project Collaborators during the reporting period							
Organization	Location	Contribution to the Project					
		Financial Support	In-Kind Support	Facilities	Collaborative Research	Personnel Exchanges	
Massachusetts							
Department of	Boston,				v	х	
Transportation	Massachusetts				Х		
(MassDOT)							
City of Lowell	Lowell,			V	V	х	
	Massachusetts			Х	Х		
Geophysical Survey	Lowell,				v	х	
Systems, Inc. (GSSI)_	Massachusetts				Х		

Changes:

The recent rapid development of coronavirus and consequent restrictions from the Massachusetts State government and the University regarding group meetings and laboratory access on campus, we have to develop various approaches to continue conducting research with restricted access to our research facilities. We have identified two approaches in the following:

Quarterly Progress Report

TIDC

- Hold daily research meetings via teleconference calls We have been holding research meetings on Zoom since March 16, 2020 and been making progress via teleconferencing.
- Transition to numerical simulation We are also in the process of setting up a server on campus to allow research assistants to remotely conduct simulation-related and data processing research tasks on the project.

We will also monitor this rapidly developing situation on coronavirus in Massachusetts and accommodate restrictions and regulations while continuing our research work on the project.

Planned Activities:

In the next reporting period, we plan to continue working on following tasks.

- Task 3: Preliminary field radar imaging of concrete bridges Have started our first preliminary field inspection. Will continue working on this task.
- Task 4: Development of EM database Have started developing this EM (electromagnetic) database and will continue working on this task.
- Task 5: Data analysis and image interpretation Have started developing algorithms for analyzing and interpreting radar images for condition assessment. Will continue developing more algorithms.